FORECLOSURE HOT SPOTS IN MARYLAND

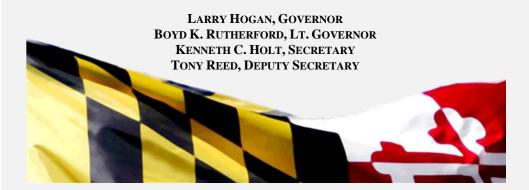
THIRD QUARTER 2018

SEPTEMBER 2018

DEPARTMENT OF HOUSING AND COMMUNITY DEVELOPMENT

HOUSING AND ECONOMIC RESEARCH OFFICE 7800 HARKINS ROAD LANHAM, MD 20706

WWW.DHCD.MARYLAND.GOV



FORECLOSURE HOT SPOTS

THIRD QUARTER 2018

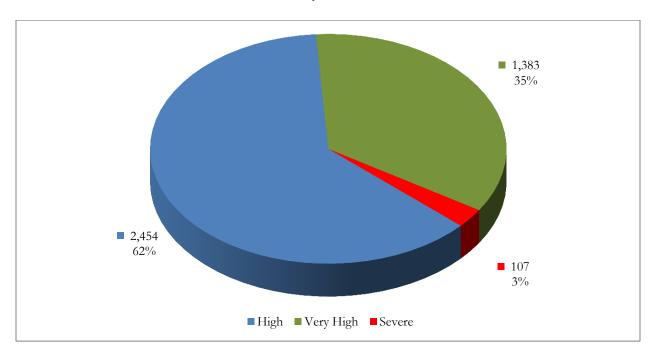
A foreclosure *Hot Spot* is defined as a community that had more than ten foreclosure events in the given quarter and recorded a foreclosure concentration ratio of greater than 100. The concentration ratio, in turn, is measured by a foreclosure index. The index measures the extent to which a community's foreclosure rate exceeds or falls short of the State average foreclosure rate.

• For example, the Franklin community in Baltimore City (zip code 21223) recorded a total of 66 foreclosure events in the third quarter, resulting in a foreclosure rate of 67 homeowner households per foreclosure and a corresponding foreclosure index of 350. As a result, the foreclosure concentration in the Franklin community is 250.1 percent above the state average index of 100.

Overall, a total of 3,944 foreclosure events, accounting for 61.7 percent of all foreclosures in the third quarter, occurred in 84 *Hot Spots* communities across Maryland.

These communities recorded an average foreclosure rate of 133 homeowner households per foreclosure and an average foreclosure index of 177. The *Hot Spots* communities are further grouped into three broad categories: "high," "very high," and "severe" (Chart 1).

CHART 1. FORECLOSURE HOT SPOTS
THIRD QUARTER 2018



FORECLOSURE HOT SPOTS CATEGORIES

- The "high" foreclosure communities posted foreclosure indices that fall between 100 and 200. Jurisdictions with a "high" foreclosure problems recorded a total of 2,454 foreclosures in 58 communities, accounting for 62.2 percent of foreclosures in all Hot Spots and 38.4 percent of all foreclosures statewide (Table 1, Chart 2). These communities recorded an average foreclosure rate of 155 and an average foreclosure index of 151.
- The "very high" group includes jurisdictions that posted foreclosure indices of between 200 and 300. Locations with a "very high" foreclosure problem recorded 1,383 events in 24 communities, representing 35.1 percent of foreclosures across all Hot Spots and 21.6 percent of foreclosures statewide. These communities had an average foreclosure rate of 98 and an average foreclosure index of 238.
- The "severe" foreclosure group consists of communities with foreclosure indices above 300. A total of 107 foreclosures in two communities, accounting for 2.7 percent of all foreclosures in Hot Spots communities and 1.7 percent of foreclosures statewide. These communities recorded an average foreclosure rate of 69 and an average foreclosure index of 340.

TABLE 1. CHARACTERISTICS OF FORECLOSURE HOT SPOTS
THIRD QUARTER 2018

Category	High	Very High	Severe	All Hot Spots Communities
Number of Communities	58	24	2	84
% of <i>Hot Spots</i> Communities	69.0%	28.6%	2.4%	100.0%
% of All Communities	11.2%	4.6%	0.4%	16.2%
Foreclosures	2,454	1,383	107	3,944
% of <i>Hot Spots</i> Communities	62.2%	35.1%	2.7%	100.0%
% of All Communities	38.4%	21.6%	1.7%	61.7%
Average Foreclosure Rate	155	98	69	133
Average Foreclosure Index	151	238	340	177
Number of Households	379,476	135,956	7,354	522,786
% of <i>Hot Spots</i> Communities	72.6%	26.0%	1.4%	100.0%
% of All Communities	25.4%	9.1%	0.5%	35.0%

CHART 2. FORECLOSURES AND FORECLOSURE INDEX: HOT SPOTS COMMUNITIES THIRD QUARTER 2018

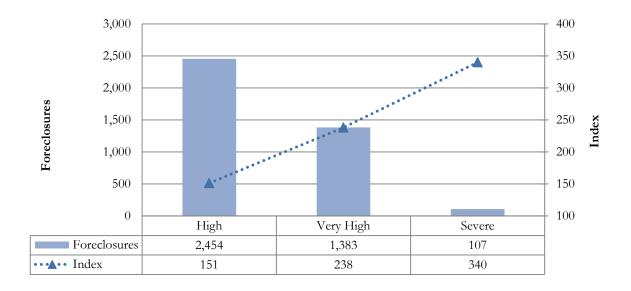


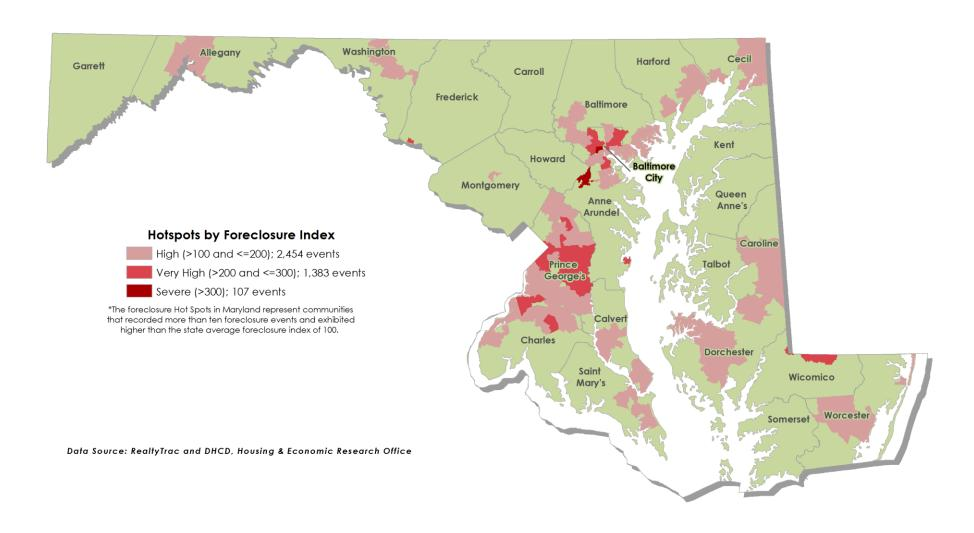
TABLE 2. FORECLOSURE *HOT SPOTS*

THIRD QUARTER 2018

	Number	Forecl	osures			NT 1 C
Jurisdiction	of Zip Codes	Events	Percent	Rate	Index	Number of Households
		Sev	ere			
Anne Arundel	1	41	38.2%	72	325	2,943
Baltimore City	1	66	61.8%	67	350	4,411
Maryland	2	107	100.0%	69	340	7,354
	V	ery High I	Foreclosure	s		
Anne Arundel	2	58	4.2%	96	243	5,553
Baltimore	2	57	4.1%	95	246	5,391
Baltimore City	10	652	47.1%	96	243	62,909
Charles	1	60	4.3%	96	243	5,789
Frederick	1	13	0.9%	108	217	1,402
Prince George's	7	529	38.2%	101	233	53,170
Wicomico	1	15	1.1%	116	201	1,742
Maryland	24	1,383	100.0%	98	238	135,956
		High For	eclosures			
Allegany	1	64	2.6%	190	123	12,147
Anne Arundel	2	116	4.7%	169	139	19,572
Baltimore	11	559	22.8%	157	149	87,606
Baltimore City	7	279	11.4%	155	151	43,135
Calvert	2	60	2.4%	149	157	8,929
Caroline	2	25	1.0%	167	140	4,176
Cecil	2	64	2.6%	217	108	13,878
Charles	5	139	5.7%	143	163	19,904
Dorchester	2	36	1.5%	179	131	6,438
Harford	4	149	6.1%	172	136	25,581
Montgomery	1	41	1.7%	198	118	8,109
Prince George's	15	781	31.8%	134	175	104,719
St. Mary's	2	34	1.4%	220	106	7,492
Washington	1	83	3.4%	165	142	13,686
Worcester	1	24	1.0%	171	137	4,104
Maryland	58	2,454	100.0%	155	151	379,476

Foreclosure Hot Spots in Maryland

Third Quarter 2018



SEVERE FORECLOSURE HOT SPOTS

The "severe" group represents communities in which the foreclosure indices exceeded 300. During the third quarter, two communities in Baltimore City and Anne Arundel County reported "severe" foreclosure concentrations. These communities reported a total of 107 foreclosure events, accounting for 2.7 percent of all foreclosures in Hot Spots communities and 1.7 percent of all foreclosures statewide (Table 3). These communities had an average foreclosure rate of 69 and an average foreclosure index of 340.

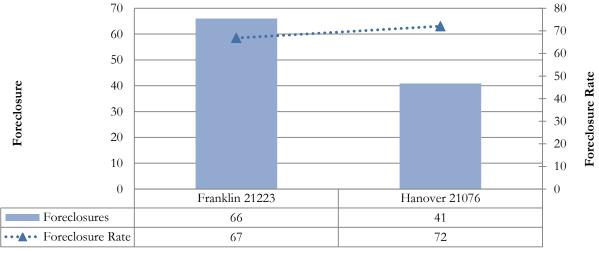
Table 3. Severe Foreclosure Hot Spots by Jurisdiction

THIRD QUARTER 2018

	Foreclosure Events		Average	Average	
Jurisdiction	Number	% of Total	Foreclosure Rate	Foreclosure Index	Homeowner Households
Anne Arundel	41	38.2%	72	325	2,943
Baltimore City	66	61.8%	67	350	4,411
Maryland	107	100.0%	69	340	7,354

Source: RealtyTrac and DHCD, Housing and Economic Research Office

CHART 3. PROPERTY FORECLOSURES IN "SEVERE" HOT SPOTS COMMUNITIES
THIRD QUARTER 2018



Source: RealtyTrac and DHCD, Housing and Economic Research Office

TABLE 4. SEVERE FORECLOSURE HOT SPOT BY COMMUNITY

THIRD QUARTER 2018

Jurisdiction	Zip Code	P.O. Name	Foreclosures	Rate	Index
Anne Arundel	21076	Hanover	41	72	325
Baltimore City	21223	Franklin	66	67	350
All Communities			107	69	340

VERY HIGH FORECLOSURE HOT SPOTS

The "very high" group includes jurisdictions that posted foreclosure indices of between 200 and 300. Jurisdictions with a "very high" foreclosure notices recorded 1,383 events in 24 communities, representing 35.1 percent of foreclosures across all Hot Spots and 21.6 percent of foreclosures statewide. These communities had an average foreclosure rate of 98 and an average foreclosure index of 238 (Table 5).

TABLE 5. VERY HIGH FORECLOSURE HOT SPOTS BY JURISDICTION
THIRD QUARTER 2018

	Foreclosure Events		Average Average		
Jurisdiction	Number	% of Total	Foreclosure Rate	Foreclosure Index	Homeowner Households
Anne Arundel	58	4.2%	96	243	5,553
Baltimore	57	4.1%	95	246	5,391
Baltimore City	652	47.1%	96	243	62,909
Charles	60	4.3%	96	243	5,789
Frederick	13	0.9%	108	217	1,402
Prince George's	529	38.2%	101	233	53,170
Wicomico	15	1.1%	116	201	1,742
Maryland	1,383	100.0%	98	238	135,956

Source: RealtyTrac and DHCD, Housing and Economic Research Office

CHART 4. PROPERTY FORECLOSURES IN TOP TEN "VERY HIGH" HOT SPOTS COMMUNITIES

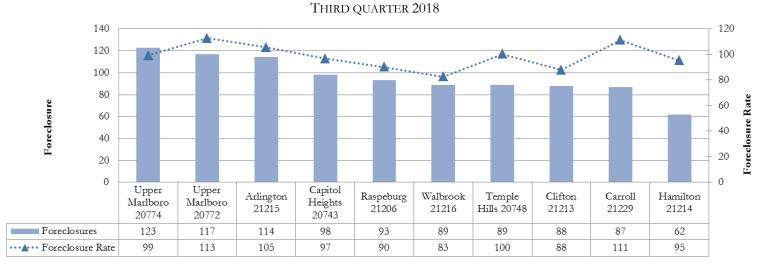


TABLE 6. VERY HIGH FORECLOSURE HOT SPOTS BY COMMUNITY

THIRD QUARTER 2018

Jurisdiction	Zip Code	P.O. Name	Foreclosures	Rate	Index
Anne Arundel	21225	Brooklyn	46	91	257
Anne Arundel	20764	Shady Side	12	116	202
Baltimore	21206	Raspeburg	44	90	259
Baltimore	21229	Carroll	13	111	210
Baltimore City	21215	Arlington	114	105	222
Baltimore City	21206	Raspeburg	93	90	259
Baltimore City	21216	Walbrook	89	83	283
Baltimore City	21213	Clifton	88	88	266
Baltimore City	21229	Carroll	87	111	210
Baltimore City	21214	Hamilton	62	95	246
Baltimore City	21217	Druid	51	93	250
Baltimore City	21225	Brooklyn	27	91	257
Baltimore City	21205	Clifton East End	26	117	201
Baltimore City	21202	Baltimore	14	105	223
Charles	20602	Waldorf	60	96	243
Frederick	21716	Brunswick	13	108	217
Prince George's	20774	Upper Marlboro	123	99	236
Prince George's	20772	Upper Marlboro	117	113	208
Prince George's	20743	Capitol Heights	98	97	242
Prince George's	20748	Temple Hills	89	100	233
Prince George's	20746	Suitland	47	102	230
Prince George's	20607	Accokeek	36	78	299
Prince George's	20769	Glenn Dale	19	96	244
Wicomico	21875	Delmar	15	116	201
	All Communities			98	238

HIGH FORECLOSURE HOT SPOTS

The "high" foreclosure communities posted foreclosure indices that fall between 100 and 200. Maryland jurisdictions with a "high" foreclosure problem recorded a total of 2,454 foreclosures in 58 communities, accounting for 62.2 percent of foreclosures in all Hot Spots and 38.4 percent of all foreclosures statewide. These areas recorded an average foreclosure rate of 155 and an average foreclosure index of 151 (Table 7).

TABLE 7. HIGH FORECLOSURE HOT SPOTS BY JURISDICTION
THIRD QUARTER 2018

	Foreclosure Events		Average	Average	
Jurisdiction	Number	% of Total	Foreclosure Rate	Foreclosure Index	Homeowner Households
Allegany	64	2.6%	190	123	12,147
Anne Arundel	116	4.7%	169	139	19,572
Baltimore	559	22.8%	157	149	87,606
Baltimore City	279	11.4%	155	151	43,135
Calvert	60	2.4%	149	157	8,929
Caroline	25	1.0%	167	140	4,176
Cecil	64	2.6%	217	108	13,878
Charles	139	5.7%	143	163	19,904
Dorchester	36	1.5%	179	131	6,438
Harford	149	6.1%	172	136	25,581
Montgomery	41	1.7%	198	118	8,109
Prince George's	781	31.8%	134	175	104,719
St. Mary's	34	1.4%	220	106	7,492
Washington	83	3.4%	165	142	13,686
Worcester	24	1.0%	171	137	4,104
Maryland	2,454	100.0%	155	151	379,476

Source: RealtyTrac and DHCD, Housing and Economic Research Office

CHART 5. PROPERTY FORECLOSURES IN TOP TEN "HIGH" HOT SPOTS COMMUNITIES

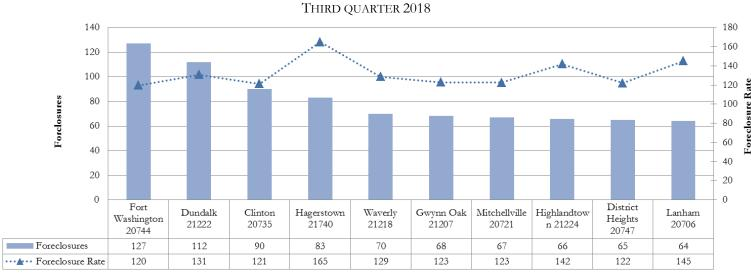


TABLE 8. HIGH FORECLOSURE HOT SPOTS BY COMMUNITY

THIRD QUARTER 2018

Allegany 21502 Cumberland 64 190 123	Jurisdiction	Zip Code	P.O. Name	Foreclosures	Rate	Index
Anne Arundel 21061 Glen Burnie 58 201 116 Baltimore 21207 Gwynn Oak 68 123 190 Baltimore 21222 Dundalk 112 131 179 Baltimore 21133 Randallstown 57 133 177 Baltimore 21224 Highlandtown 24 142 165 Baltimore 21224 Windsor Mill 47 147 159 Baltimore 21239 Northwood 12 155 151 Baltimore 21221 Essex 58 173 136 Baltimore 21212 Owings Mills 64 199 118 Baltimore 21217 Covans 19 206 114 Baltimore City 21221 Govans 19 206 114 Baltimore City 21224 Highlandtown 66 142 165 Baltimore City 21238 Northwood 34 155 <td>Allegany</td> <td>21502</td> <td>Cumberland</td> <td>64</td> <td>190</td> <td>123</td>	Allegany	21502	Cumberland	64	190	123
Baltimore 21207 Gwynn Oak 68 123 190 Baltimore 21222 Dundalk 112 131 179 Baltimore 21234 Randallstown 57 133 177 Baltimore 21224 Highlandtown 24 142 165 Baltimore 21224 Windsor Mill 47 147 159 Baltimore 21221 Essex 58 173 136 Baltimore 21221 Essex 58 173 136 Baltimore 21221 Essex 58 173 136 Baltimore 21220 Middle River 56 177 133 Baltimore 21217 Gwinn Oak 24 14 200 117 Baltimore 21212 Govans 19 206 114 Baltimore City 21218 Waverly 70 129 182 Baltimore City 21239 Northwood 34 155 <td>Anne Arundel</td> <td>21060</td> <td>Glen Burnie</td> <td>58</td> <td>136</td> <td>172</td>	Anne Arundel	21060	Glen Burnie	58	136	172
Baltimore 21222 Dundalk 112 131 179 Baltimore 21133 Randallstown 57 133 177 Baltimore 21244 Highlandtown 24 142 165 Baltimore 21244 Windsor Mill 47 147 159 Baltimore 21224 Essex 58 173 136 Baltimore 21221 Essex 58 173 136 Baltimore 21221 Essex 58 173 136 Baltimore 21221 Govans 16 499 18 Baltimore 21212 Govans 19 206 114 Baltimore City 21207 Gwynn Oak 27 123 190 Baltimore City 21221 Govans 19 206 114 Baltimore City 21224 Highlandtown 66 142 165 Baltimore City 21230 Morrell Park 43 193 <	Anne Arundel	21061	Glen Burnie	58	201	116
Baltimore 21133 Randallstown 57 133 177 Baltimore 21224 Highlandtown 24 142 165 Baltimore 21234 Windsor Mill 47 147 159 Baltimore 21239 Northwood 12 155 151 Baltimore 21221 Essex 58 173 136 Baltimore 21220 Middle River 56 177 133 Baltimore 21117 Owings Mills 64 199 118 Baltimore 21227 Halethorpe 41 200 117 Baltimore 21212 Govans 19 206 114 Baltimore City 21220 Gwynn Oak 27 123 190 Baltimore City 21224 Highlandtown 66 142 165 Baltimore City 21239 Northwood 34 155 151 Baltimore City 21230 Morrell Park 43	Baltimore	21207	Gwynn Oak	68	123	190
Baltimore 21224 Highlandtown 24 142 165 Baltimore 21244 Windsor Mill 47 147 159 Baltimore 21224 Windsor Mill 47 147 159 Baltimore 21221 Essex 58 173 136 Baltimore 21221 Essex 58 173 136 Baltimore 21221 Middle River 56 177 133 Baltimore 21117 Owings Mills 64 199 118 Baltimore 21212 Govans 19 206 114 Baltimore 21212 Govans 19 206 114 Baltimore City 21221 Govans 19 206 114 Baltimore City 21224 Highlandtown 66 142 165 Baltimore City 21230 Northwood 34 155 151 Baltimore City 21231 Patreson 13 193	Baltimore	21222	Dundalk	112	131	179
Baltimore 21244 Windsor Mill 47 147 159 Baltimore 21239 Northwood 12 155 151 Baltimore 21221 Essex 58 173 136 Baltimore 21220 Middle River 56 177 133 Baltimore 21117 Owings Mills 64 199 118 Baltimore 21227 Halethorpe 41 200 117 Baltimore 21212 Govans 19 206 114 Baltimore City 21218 Waverly 70 129 182 Baltimore City 21224 Highlandtown 66 142 165 Baltimore City 21239 Northwood 34 155 151 Baltimore City 21239 Northwood 34 155 151 Baltimore City 21231 Patterson 13 194 121 Baltimore City 21231 Patterson 13	Baltimore	21133	Randallstown	57	133	177
Baltimore 21239 Northwood 12 155 151 Baltimore 21221 Essex 58 173 136 Baltimore 21220 Middle River 56 177 133 Baltimore 21117 Owings Mills 64 199 118 Baltimore 21212 Govans 19 206 114 Baltimore 21212 Govans 19 206 114 Baltimore City 21212 Waverly 70 129 182 Baltimore City 21218 Waverly 70 129 182 Baltimore City 21223 Morrhwood 34 155 151 Baltimore City 21230 Morrell Park 43 193 121 Baltimore City 21231 Patterson 13 194 121 Baltimore City 21231 Patterson 13 194 121 Baltimore City 21231 Patterson 13	Baltimore	21224	Highlandtown	24	142	165
Baltimore 21221 Essex 58 173 136 Baltimore 21220 Middle River 56 177 133 Baltimore 21117 Owings Mills 64 199 118 Baltimore 212127 Halethorpe 41 200 117 Baltimore 21212 Govans 19 206 114 Baltimore City 21218 Waverly 70 129 182 Baltimore City 21218 Waverly 70 129 182 Baltimore City 21224 Highlandtown 66 142 165 Baltimore City 21239 Northwood 34 155 151 Baltimore City 21239 Northwood 34 155 151 Baltimore City 21231 Patterson 13 194 121 Baltimore City 21231 Patterson 13 194 121 Baltimore City 21231 Patterson 13	Baltimore	21244	Windsor Mill	47	147	159
Baltimore 21220 Middle River 56 177 133 Baltimore 21117 Owings Mills 64 199 118 Baltimore 21227 Halethorpe 41 200 117 Baltimore 21212 Govans 19 206 114 Baltimore City 21207 Gwynn Oak 27 123 190 Baltimore City 21218 Waverly 70 129 182 Baltimore City 21239 Northwood 34 155 151 Baltimore City 21230 Morrell Park 43 193 121 Baltimore City 21231 Patterson 13 194 121 Baltimore City 21230 Patterson	Baltimore	21239	Northwood	12	155	151
Baltimore 21117 Owings Mills 64 199 118 Baltimore 21227 Halethorpe 41 200 117 Baltimore 21212 Govans 19 206 114 Baltimore City 21207 Gwynn Oak 27 123 190 Baltimore City 21224 Highlandtown 66 142 165 Baltimore City 21239 Northwood 34 155 151 Baltimore City 21230 Morrell Park 43 193 121 Baltimore City 21231 Patterson 13 194 121 Baltimore City 21231 Patterson 13 123 121 Baltimore City 21231 Patterson	Baltimore	21221	Essex	58	173	136
Baltimore 21227 Halethorpe 41 200 117 Baltimore 21212 Govans 19 206 114 Baltimore City 21207 Gwynn Oak 27 123 190 Baltimore City 21218 Waverly 70 129 182 Baltimore City 21224 Highlandtown 66 142 165 Baltimore City 21239 Northwood 34 155 151 Baltimore City 21231 Patterson 13 194 121 Baltimore City 21231 Patterson 13 123 121 Baltimore City 21231 Patterson	Baltimore	21220	Middle River	56	177	133
Baltimore 21212 Govans 19 206 114 Baltimore City 21207 Gwynn Oak 27 123 190 Baltimore City 21218 Waverly 70 129 182 Baltimore City 21224 Highlandtown 66 142 165 Baltimore City 21239 Northwood 34 155 151 Baltimore City 21230 Morrell Park 43 193 121 Baltimore City 21231 Patterson 13 194 121 Baltimore City 21231 Patterson 13 194 121 Baltimore City 21231 Patterson 13 194 121 Baltimore City 21223 Potterson 13 194 121 Baltimore City 21230 Morrell Park 43 193 121 Calvert 20657 Lusby 47 128 183 Calvert 20658 Prince Frederick <	Baltimore	21117	Owings Mills	64	199	118
Baltimore City 21207 Gwynn Oak 27 123 190 Baltimore City 21218 Waverly 70 129 182 Baltimore City 21224 Highlandtown 66 142 165 Baltimore City 21239 Northwood 34 155 151 Baltimore City 21230 Morrell Park 43 193 121 Baltimore City 21231 Patterson 13 194 121 Baltimore City 21231 Patterson 13 193 121 Calvert 20657 Lusby 47 128 183 Calvert 21632 Federalsburg	Baltimore	21227	Halethorpe	41	200	117
Baltimore City 21218 Waverly 70 129 182 Baltimore City 21224 Highlandtown 66 142 165 Baltimore City 21239 Northwood 34 155 151 Baltimore City 21230 Morrell Park 43 193 121 Baltimore City 21231 Patterson 13 194 121 Baltimore City 21212 Govans 26 206 114 Calvert 20657 Lusby 47 128 183 Calvert 20668 Prince Frederick 13 225 104 Caroline 21632 Federalsburg 11 130 180 Caroline 21629 Denton 14 196 119 Cecil 21903 Perryville 11 172 136 Cecil 21921 Elkton 53 226 103 Charles 20695 White Plains 23 121	Baltimore	21212	Govans	19	206	114
Baltimore City 21224 Highlandtown 66 142 165 Baltimore City 21239 Northwood 34 155 151 Baltimore City 21230 Morrell Park 43 193 121 Baltimore City 21231 Patterson 13 194 121 Baltimore City 21212 Govans 26 206 114 Calvert 20657 Lusby 47 128 183 Calvert 20678 Prince Frederick 13 225 104 Caroline 21632 Federalsburg 11 130 180 Caroline 21632 Federalsburg 11 130 180 Caroline 21632 Pederalsburg 11 130 180 Caroline 21632 Pederalsburg 11 130 180 Caroline 21632 Pederalsburg 11 172 136 Cacil 21903 Perryville 11	Baltimore City	21207	Gwynn Oak	27	123	190
Baltimore City 21239 Northwood 34 155 151 Baltimore City 21230 Morrell Park 43 193 121 Baltimore City 21231 Patterson 13 194 121 Baltimore City 21212 Govans 26 206 114 Calvert 20657 Lusby 47 128 183 Calvert 20678 Prince Frederick 13 225 104 Caroline 21632 Federalsburg 11 130 180 Caroline 21632 Federalsburg 11 130 180 Caroline 21632 Federalsburg 11 130 180 Caroline 21632 Penton 14 196 119 Cecil 21903 Perryville 11 172 136 Cecil 21921 Elkton 53 226 103 Charles 20695 White Plains 23 121 <	Baltimore City	21218	Waverly	70	129	182
Baltimore City 21230 Morrell Park 43 193 121 Baltimore City 21231 Patterson 13 194 121 Baltimore City 21212 Govans 26 206 114 Calvert 20657 Lusby 47 128 183 Calvert 20678 Prince Frederick 13 225 104 Caroline 21632 Federalsburg 11 130 180 Caroline 21629 Denton 14 196 119 Cecil 21903 Perryville 11 172 136 Cecil 21921 Elkton 53 226 103 Charles 20695 White Plains 23 121 193 Charles 20603 Waldorf 53 123 190 Charles 20616 Bryans Road 15 124 189 Charles 20601 Waldorf 35 172 136 <	Baltimore City	21224	Highlandtown	66	142	165
Baltimore City 21231 Patterson 13 194 121 Baltimore City 21212 Govans 26 206 114 Calvert 20657 Lusby 47 128 183 Calvert 20678 Prince Frederick 13 225 104 Caroline 21632 Federalsburg 11 130 180 Caroline 21629 Denton 14 196 119 Cecil 21903 Perryville 11 172 136 Cecil 21921 Elkton 53 226 103 Charles 20695 White Plains 23 121 193 Charles 20603 Waldorf 53 123 190 Charles 20616 Bryans Road 15 124 189 Charles 20601 Waldorf 35 172 136 Charles 20601 Indian Head 13 211 111	Baltimore City	21239	Northwood	34	155	151
Baltimore City 21212 Govans 26 206 114 Calvert 20657 Lusby 47 128 183 Calvert 20678 Prince Frederick 13 225 104 Caroline 21632 Federalsburg 11 130 180 Caroline 21632 Federalsburg 11 130 180 Caroline 21629 Denton 14 196 119 Caroline 21629 Denton 14 196 119 Cecil 21921 Elkton 53 226 103 Cecil 21921 Elkton 53 226 103 Charles 20695 White Plains 23 121 193 Charles 20603 Waldorf 53 123 190 Charles 20601 Bryans Road 15 124 189 Charles 20601 Waldorf 35 172 136	Baltimore City	21230	Morrell Park	43	193	121
Calvert 20657 Lusby 47 128 183 Calvert 20678 Prince Frederick 13 225 104 Caroline 21632 Federalsburg 11 130 180 Caroline 21629 Denton 14 196 119 Caroline 21629 Denton 14 196 119 Cecil 21930 Perspecial 11 172 136 Charles 20695 White Plains 23 121 193 Charles 20601 Bryans Road 15 124 189 Charles	Baltimore City	21231	Patterson	13	194	121
Calvert 20678 Prince Frederick 13 225 104 Caroline 21632 Federalsburg 11 130 180 Caroline 21629 Denton 14 196 119 Cecil 21903 Perryville 11 172 136 Cecil 21921 Elkton 53 226 103 Charles 20695 White Plains 23 121 193 Charles 20603 Waldorf 53 123 190 Charles 20616 Bryans Road 15 124 189 Charles 20601 Waldorf 35 172 136 Charles 20601 Waldorf 35 172 136 Charles 20601 Waldorf 35 172 136 Charles 20640 Indian Head 13 211 111 Dorchester 21643 Hurlock 14 123 191	Baltimore City	21212	Govans	26	206	114
Caroline 21632 Federalsburg 11 130 180 Caroline 21629 Denton 14 196 119 Cecil 21903 Perryville 11 172 136 Cecil 21921 Elkton 53 226 103 Charles 20695 White Plains 23 121 193 Charles 20603 Waldorf 53 123 190 Charles 20616 Bryans Road 15 124 189 Charles 20601 Waldorf 35 172 136 Charles 20601 Waldorf 35 172 136 Charles 20640 Indian Head 13 211 111 Dorchester 21643 Hurlock 14 123 191 Dorchester 21613 Cambridge 22 215 109 Harford 21040 Edgewood 49 128 182	Calvert	20657	Lusby	47	128	183
Caroline 21629 Denton 14 196 119 Cecil 21903 Perryville 11 172 136 Cecil 21921 Elkton 53 226 103 Charles 20695 White Plains 23 121 193 Charles 20603 Waldorf 53 123 190 Charles 20616 Bryans Road 15 124 189 Charles 20601 Waldorf 35 172 136 Charles 20640 Indian Head 13 211 111 Dorchester 21643 Hurlock 14 123 191 Dorchester 21613 Cambridge 22 215 109 Harford 21040 Edgewood 49 128 182 Harford 21078 Havre de Grace 25 189 124 Harford 21078 Abingdon 41 210 111	Calvert	20678	Prince Frederick	13	225	104
Cecil 21903 Perryville 11 172 136 Cecil 21921 Elkton 53 226 103 Charles 20695 White Plains 23 121 193 Charles 20603 Waldorf 53 123 190 Charles 20616 Bryans Road 15 124 189 Charles 20601 Waldorf 35 172 136 Charles 20601 Waldorf 35 172 136 Charles 20601 Indian Head 13 211 111 Dorchester 21643 Hurlock 14 123 191 Dorchester 21613 Cambridge 22 215 109 Harford 21040 Edgewood 49 128 182 Harford 21001 Aberdeen 34 175 133 Harford 21078 Havre de Grace 25 189 124	Caroline	21632	Federalsburg	11	130	180
Cecil 21921 Elkton 53 226 103 Charles 20695 White Plains 23 121 193 Charles 20603 Waldorf 53 123 190 Charles 20616 Bryans Road 15 124 189 Charles 20601 Waldorf 35 172 136 Charles 20640 Indian Head 13 211 111 Dorchester 21643 Hurlock 14 123 191 Dorchester 21613 Cambridge 22 215 109 Harford 21040 Edgewood 49 128 182 Harford 21001 Aberdeen 34 175 133 Harford 21078 Havre de Grace 25 189 124 Harford 21009 Abingdon 41 210 111 Montgomery 20886 Montgomery Village 41 198 118	Caroline	21629	Denton	14	196	119
Charles 20695 White Plains 23 121 193 Charles 20603 Waldorf 53 123 190 Charles 20616 Bryans Road 15 124 189 Charles 20601 Waldorf 35 172 136 Charles 20640 Indian Head 13 211 111 Dorchester 21643 Hurlock 14 123 191 Dorchester 21613 Cambridge 22 215 109 Harford 21040 Edgewood 49 128 182 Harford 21001 Aberdeen 34 175 133 Harford 21078 Havre de Grace 25 189 124 Harford 21009 Abingdon 41 210 111 Montgomery 20886 Montgomery Village 41 198 118 Prince George's 20744 Fort Washington 127 120 <td< td=""><td>Cecil</td><td>21903</td><td>Perryville</td><td>11</td><td>172</td><td>136</td></td<>	Cecil	21903	Perryville	11	172	136
Charles 20603 Waldorf 53 123 190 Charles 20616 Bryans Road 15 124 189 Charles 20601 Waldorf 35 172 136 Charles 20640 Indian Head 13 211 111 Dorchester 21643 Hurlock 14 123 191 Dorchester 21613 Cambridge 22 215 109 Harford 21040 Edgewood 49 128 182 Harford 21001 Aberdeen 34 175 133 Harford 21078 Havre de Grace 25 189 124 Harford 21009 Abingdon 41 210 111 Montgomery 20886 Montgomery Village 41 198 118 Prince George's 20744 Fort Washington 127 120 195 Prince George's 20613 Brandywine 27 120 195 Prince George's 20735 Clinton 90 121	Cecil	21921	Elkton	53	226	103
Charles 20616 Bryans Road 15 124 189 Charles 20601 Waldorf 35 172 136 Charles 20640 Indian Head 13 211 111 Dorchester 21643 Hurlock 14 123 191 Dorchester 21613 Cambridge 22 215 109 Harford 21040 Edgewood 49 128 182 Harford 21001 Aberdeen 34 175 133 Harford 21078 Havre de Grace 25 189 124 Harford 21009 Abingdon 41 210 111 Montgomery 20886 Montgomery Village 41 198 118 Prince George's 20744 Fort Washington 127 120 195 Prince George's 20613 Brandywine 27 120 195 Prince George's 20735 Clinton 90 121 <td>Charles</td> <td>20695</td> <td>White Plains</td> <td>23</td> <td>121</td> <td>193</td>	Charles	20695	White Plains	23	121	193
Charles 20601 Waldorf 35 172 136 Charles 20640 Indian Head 13 211 111 Dorchester 21643 Hurlock 14 123 191 Dorchester 21613 Cambridge 22 215 109 Harford 21040 Edgewood 49 128 182 Harford 21001 Aberdeen 34 175 133 Harford 21078 Havre de Grace 25 189 124 Harford 21009 Abingdon 41 210 111 Montgomery 20886 Montgomery Village 41 198 118 Prince George's 20744 Fort Washington 127 120 195 Prince George's 20613 Brandywine 27 120 195 Prince George's 20735 Clinton 90 121 193 Prince George's 20747 District Heights 65	Charles	20603	Waldorf	53	123	190
Charles 20640 Indian Head 13 211 111 Dorchester 21643 Hurlock 14 123 191 Dorchester 21613 Cambridge 22 215 109 Harford 21040 Edgewood 49 128 182 Harford 21001 Aberdeen 34 175 133 Harford 21078 Havre de Grace 25 189 124 Harford 21009 Abingdon 41 210 111 Montgomery 20886 Montgomery Village 41 198 118 Prince George's 20744 Fort Washington 127 120 195 Prince George's 20613 Brandywine 27 120 195 Prince George's 20735 Clinton 90 121 193 Prince George's 20747 District Heights 65 122 192	Charles	20616	Bryans Road	15	124	189
Dorchester 21643 Hurlock 14 123 191 Dorchester 21613 Cambridge 22 215 109 Harford 21040 Edgewood 49 128 182 Harford 21001 Aberdeen 34 175 133 Harford 21078 Havre de Grace 25 189 124 Harford 21009 Abingdon 41 210 111 Montgomery 20886 Montgomery Village 41 198 118 Prince George's 20744 Fort Washington 127 120 195 Prince George's 20613 Brandywine 27 120 195 Prince George's 20735 Clinton 90 121 193 Prince George's 20747 District Heights 65 122 192	Charles	20601	Waldorf	35	172	136
Dorchester 21613 Cambridge 22 215 109 Harford 21040 Edgewood 49 128 182 Harford 21001 Aberdeen 34 175 133 Harford 21078 Havre de Grace 25 189 124 Harford 21009 Abingdon 41 210 111 Montgomery 20886 Montgomery Village 41 198 118 Prince George's 20744 Fort Washington 127 120 195 Prince George's 20613 Brandywine 27 120 195 Prince George's 20735 Clinton 90 121 193 Prince George's 20747 District Heights 65 122 192	Charles	20640	Indian Head	13	211	111
Harford 21040 Edgewood 49 128 182 Harford 21001 Aberdeen 34 175 133 Harford 21078 Havre de Grace 25 189 124 Harford 21009 Abingdon 41 210 111 Montgomery 20886 Montgomery Village 41 198 118 Prince George's 20744 Fort Washington 127 120 195 Prince George's 20613 Brandywine 27 120 195 Prince George's 20735 Clinton 90 121 193 Prince George's 20747 District Heights 65 122 192	Dorchester	21643	Hurlock	14	123	191
Harford 21001 Aberdeen 34 175 133 Harford 21078 Havre de Grace 25 189 124 Harford 21009 Abingdon 41 210 111 Montgomery 20886 Montgomery Village 41 198 118 Prince George's 20744 Fort Washington 127 120 195 Prince George's 20613 Brandywine 27 120 195 Prince George's 20735 Clinton 90 121 193 Prince George's 20747 District Heights 65 122 192	Dorchester	21613	Cambridge	22	215	109
Harford 21078 Havre de Grace 25 189 124 Harford 21009 Abingdon 41 210 111 Montgomery 20886 Montgomery Village 41 198 118 Prince George's 20744 Fort Washington 127 120 195 Prince George's 20613 Brandywine 27 120 195 Prince George's 20735 Clinton 90 121 193 Prince George's 20747 District Heights 65 122 192	Harford	21040	Edgewood	49	128	182
Harford 21009 Abingdon 41 210 111 Montgomery 20886 Montgomery Village 41 198 118 Prince George's 20744 Fort Washington 127 120 195 Prince George's 20613 Brandywine 27 120 195 Prince George's 20735 Clinton 90 121 193 Prince George's 20747 District Heights 65 122 192	Harford	21001	Aberdeen	34	175	133
Montgomery 20886 Montgomery Village 41 198 118 Prince George's 20744 Fort Washington 127 120 195 Prince George's 20613 Brandywine 27 120 195 Prince George's 20735 Clinton 90 121 193 Prince George's 20747 District Heights 65 122 192	Harford	21078	Havre de Grace	25	189	124
Prince George's 20744 Fort Washington 127 120 195 Prince George's 20613 Brandywine 27 120 195 Prince George's 20735 Clinton 90 121 193 Prince George's 20747 District Heights 65 122 192	Harford	21009	Abingdon	41	210	111
Prince George's 20613 Brandywine 27 120 195 Prince George's 20735 Clinton 90 121 193 Prince George's 20747 District Heights 65 122 192	Montgomery	20886	Montgomery Village	41	198	118
Prince George's 20613 Brandywine 27 120 195 Prince George's 20735 Clinton 90 121 193 Prince George's 20747 District Heights 65 122 192		20744	Fort Washington	127	120	195
Prince George's 20735 Clinton 90 121 193 Prince George's 20747 District Heights 65 122 192			Brandywine	27	120	
Prince George's 20747 District Heights 65 122 192		20735	Clinton	90	121	
	Prince George's	20747	District Heights	65		
	Prince George's	20721		67	123	191

Table 8. High Foreclosure Hot Spots By Community - Continued Third quarter 2018

Jurisdiction	Zip Code	P.O. Name	Foreclosures	Rate	Index
Prince George's	20784	Cheverly	45	123	191
Prince George's	20720	Bowie	47	132	177
Prince George's	20716	Mitchellville	45	134	174
Prince George's	20785	Cheverly	49	143	163
Prince George's	20706	Lanham	64	145	161
Prince George's	20745	Oxon Hill	33	148	159
Prince George's	20708	Laurel	26	150	156
Prince George's	20705	Beltsville	33	150	156
Prince George's	20707	Laurel	40	177	132
Prince George's	20770	Greenbelt	24	184	127
St. Mary's	20653	Lexington Park	22	214	109
St. Mary's	20619	California	12	232	101
Washington	21740	Hagerstown	83	165	142
Worcester	21842	Ocean City	24	171	137
All Communities			2,454	155	151